## III.1 Damaging Effects of Earthquakes

- Damage from Earthquake Shaking Seismic Intensity, Strong Ground Motion
- Quantifying Earthquake Shaking Attenuation Relations
- Frequency Dependence of Strong Ground Motions
- Site Effects
- Other Damaging Effects of Earthquakes Tsunami, Fires, Landslides, Ground Deformation, Liquefaction

## 'Earthquake don't kill people, structures do'



The number one cause of damage from earthquakes is due to failures in the built environment from ground shaking

(The number two cause is tsunamis)

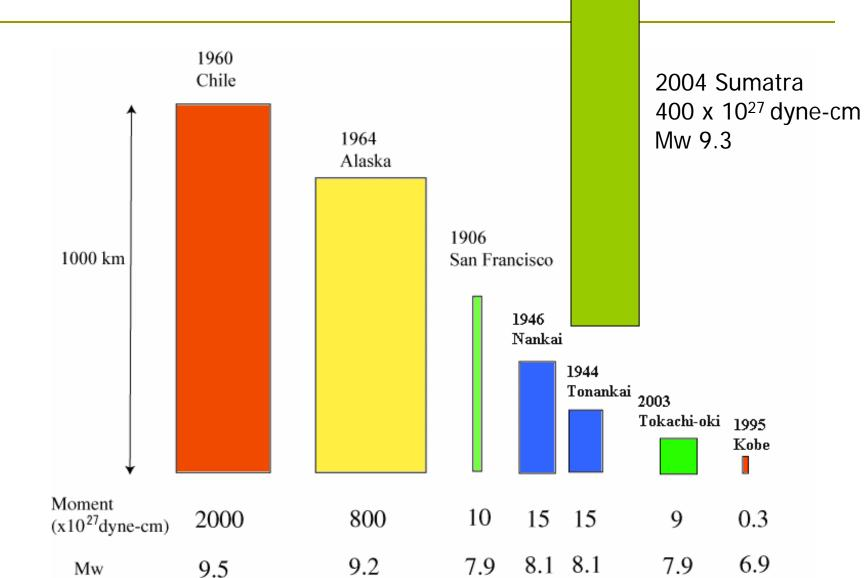
1999 Izmit, Turkey earthquake


## Modified Mercalli Intensity

Barely felt

- II Felt by only few people
- III Felt noticeably, standing autos rock slightly
- IV Felt by many, windows and walls creak
- V Felt by nearly everyone, some dishes and windows broken
- VI Felt by all, damaged plaster and chimneys
- VII Damage to poorly constructed buildings
- VIII Collapse of poorly constructed buildings, slight damage to well built structures
- IX Considerable damage to well constructed buildings, buildings shifted off foundations
- X Damage to well built wooden structures, some masonry buildings destroyed, train rails bent, landslides
- XI Few masonry structure remain standing, bridges destroyed, ground fissures
- XII Damage total

# Fault areas of some famous earthquakes





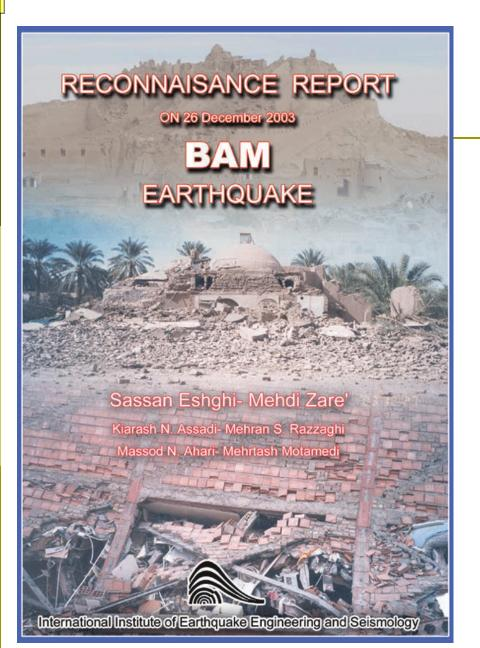


## Kashimir, Pakistan Earthquake

October 8, 2005 Mw 7.6

Deaths >80,000 Injured >200,000 Homeless >4,000,000

http://www.eeri.org/lfe/clearinghouse/kashmir/reports/kashmir\_eeri\_1st\_report.pdf



## Bam, Iran Earthquake

December 26, 2003 Mw 6.5 Depth 7 km

Deaths Injured Collapsed Buildings ~43,200 ~20,000 ~50,000

http://www.iiees.ac.ir/English/Bam\_report\_english.html

## Latur, India Earthquake



September 30, 1993 Mw 6.1 Depth 7 km

Deaths Injured Collapsed Buildings

7600 ~16,000 ~30,000








1995 Kobe, Japan Earthquake

Hyogo-ken Nanbu (Kobe) January 17, 1995 Mw 6.9 (Mjma 7.3)

Deaths 5096 Injured 26,797 Damage ~US\$100 billion


## 1995 Northridge, California Earthquake



Northridge, California (Los Angeles) January 17, 1994 Mw 6.7

Deaths 57 Injured 9,158 Damage ~US\$20 billion

## Collapsed Bridges in Northridge Earthquake



There were 5 collapses and over 170 damaged bridges around Los Angeles

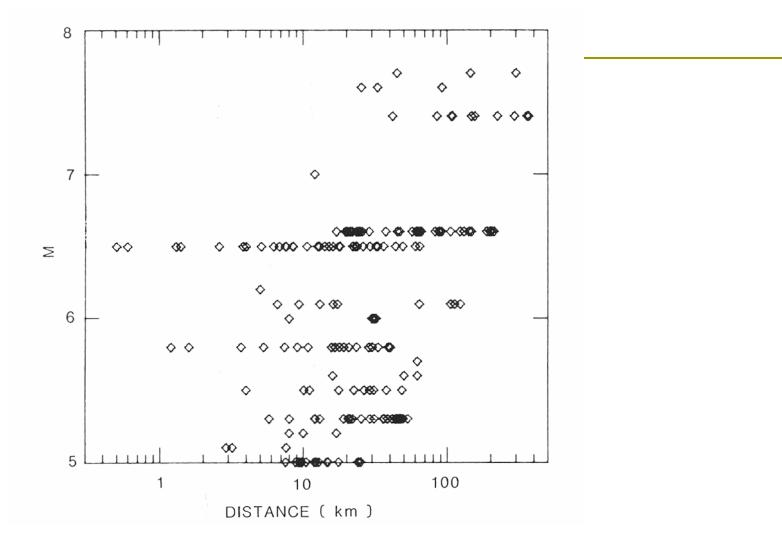
I5-SH14 Interchange

## One year later in Japan...



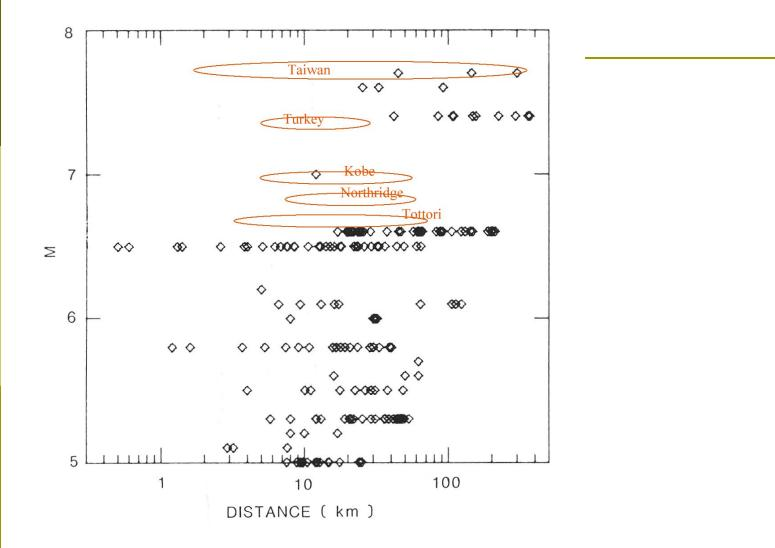
Collapsed Hanshin Highway in Kobe

## Strong-motion data in 1982

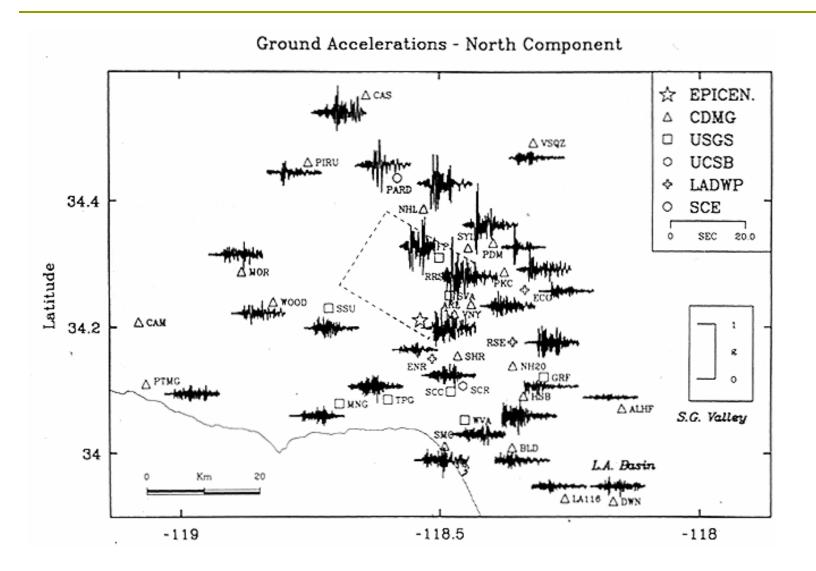


Boore and Joyner, 1982

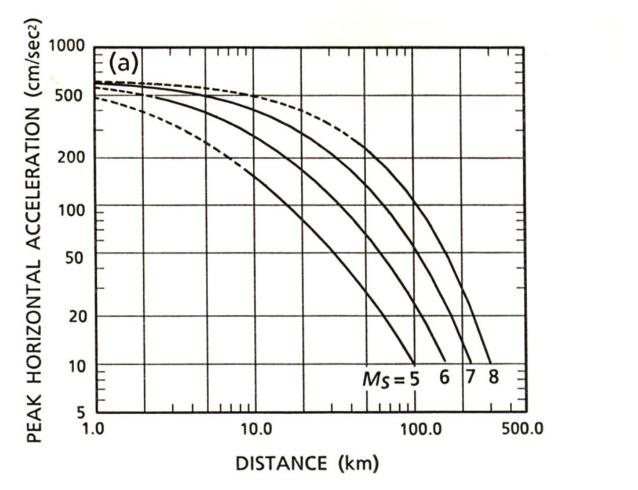
## Strong-motion data in 2002



## Strong-motion Recordings from the Northridge Earthquake

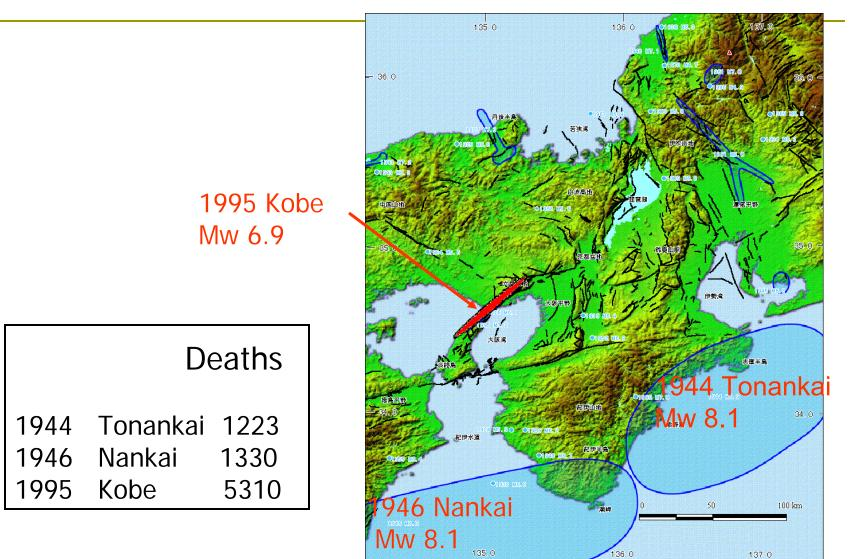


## **Attenuation Relations**

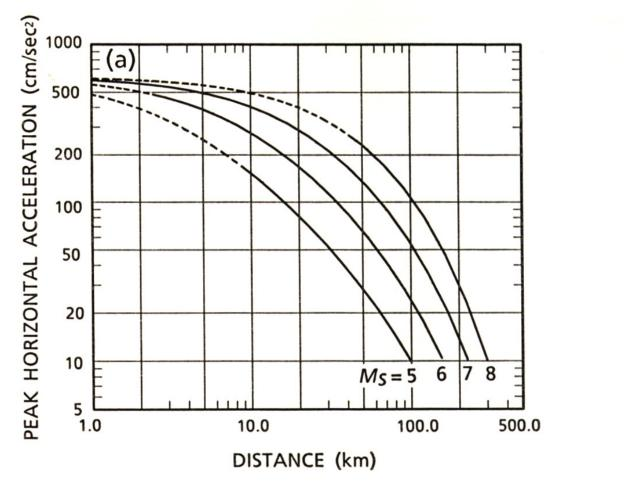


Fukushima and Tanaka, 1990

## Distance to Earthquake is Most Important Factor for Shaking Damage

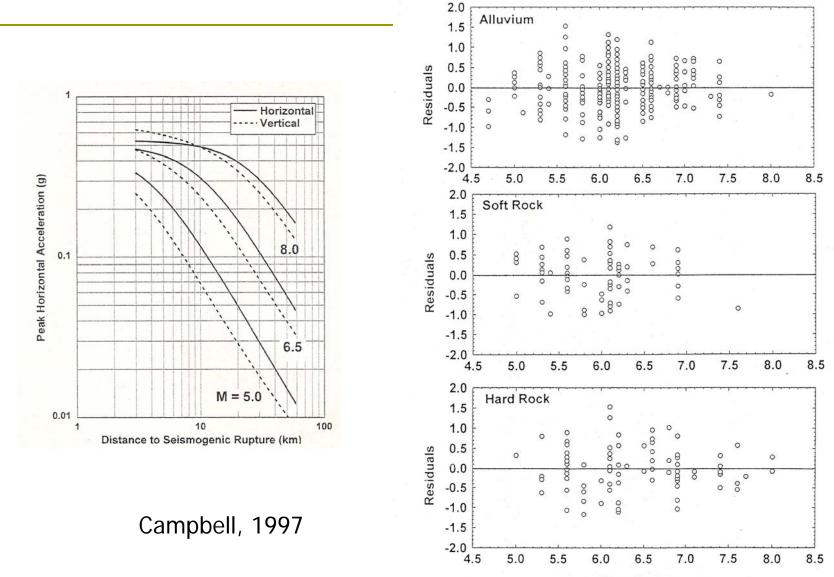


## **Attenuation Relations**



Fukushima and Tanaka, 1990

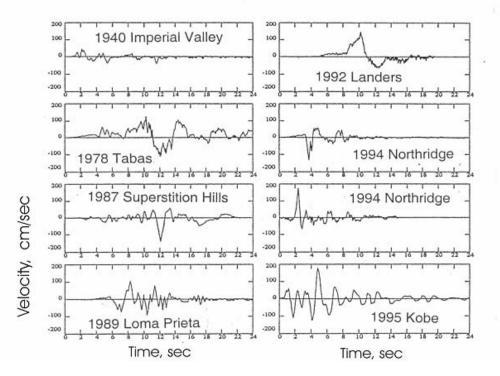
### Large Variability in Ground Motions

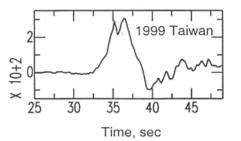


Magnitude

## Large Recorded Ground Velocities


#### Ground-Motion Velocity from Large Earthquakes



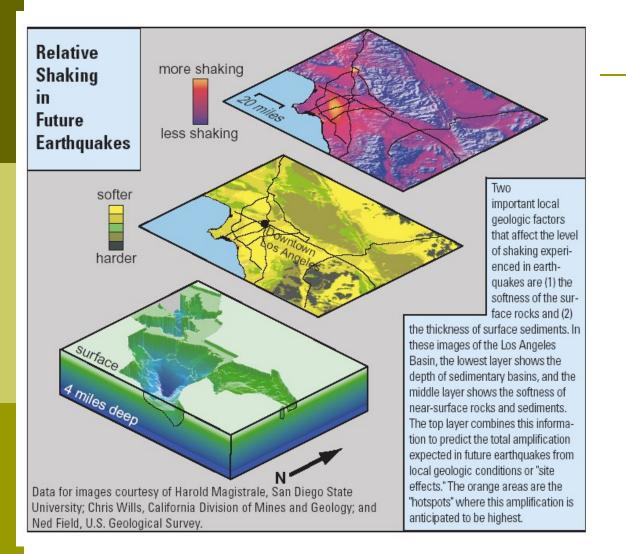


## Important Factors for Evaluating Strong Shaking

- Frequency Dependence
- Regional Attenuation
- Site Effects



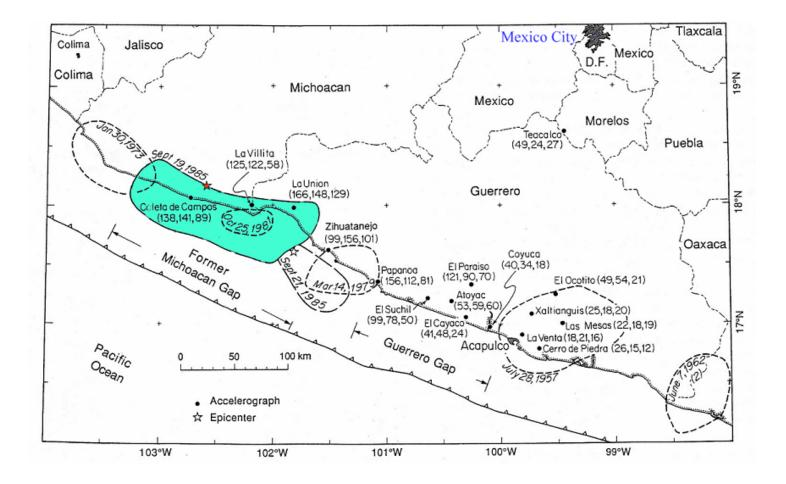
### Site Response



Soft surface soils can amplify seismic waves

#### http://geopubs.wr.usgs.gov/fact-sheet/fs001-01/

## Site Response: 1985 Michoacan, Mexico Earthquake

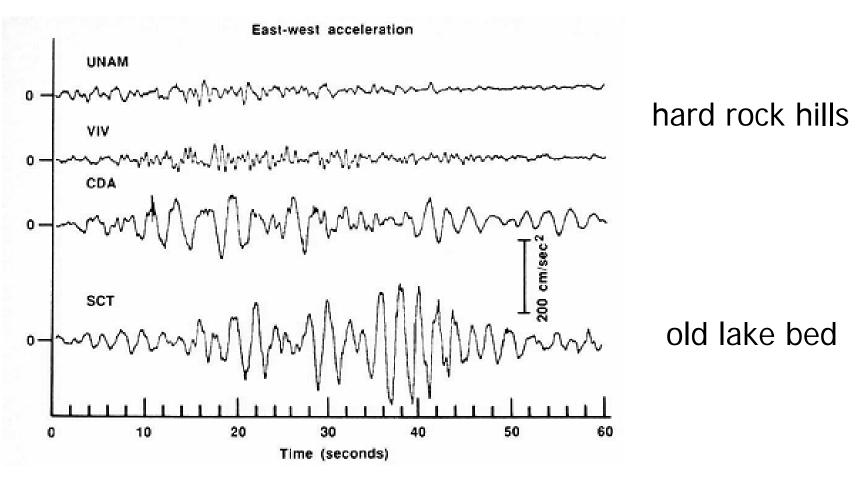




## Mexico City

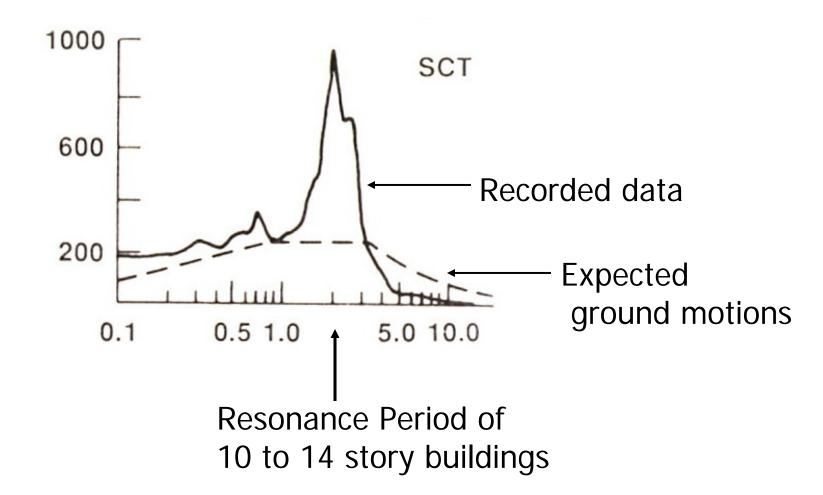
- 350 km from earthquake
- 9000 deaths
- collapse of 371 high rise structures, especially 10-14 story buildings

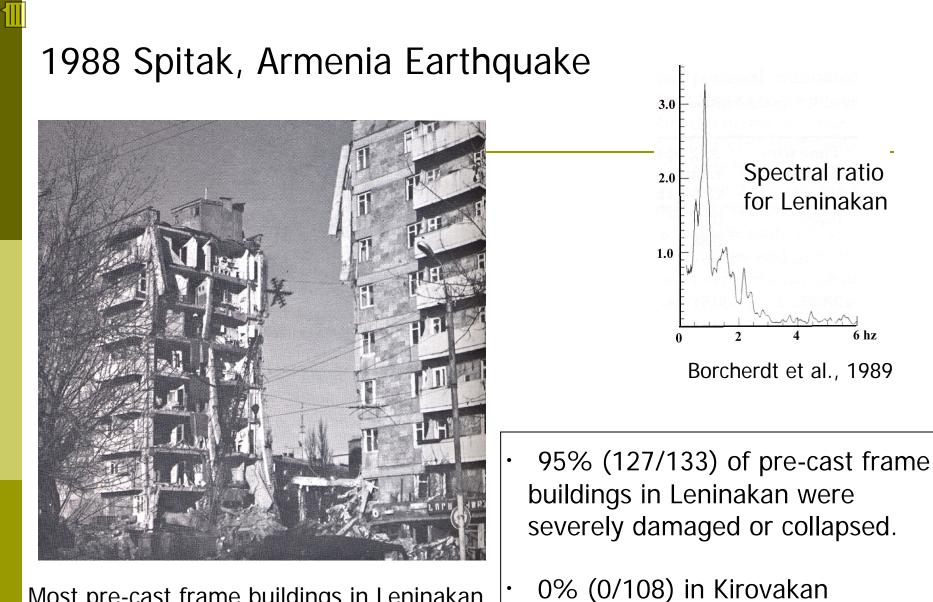
## Strong-motion Records from Mexico City



Anderson et al., 1986

## Mexico City Acceleration Response Spectrum





Most pre-cast frame buildings in Leninakan and Kirovakan were 9-story Soviet Building Type 111.

Wyllie and Filson, 1989

## Other Damaging Effects from Earthquakes


- Tsunamis
- Fires
- Ground Deformations
- Landslides
- Liquefaction

## Landslides




Large landslide from the 2005 Pakistan earthquake http://www.eeri.org/lfe/clearinghouse/kashmir/reports/kashmir\_eeri\_1st\_report.pdf

## Landslides



Large landslide from the 1999 Chi-Chi Taiwan earthquake


## Fires



# Large fires following the 1995 Kobe earthquake

## Liquefaction

## Liquefaction causing toppled buildings in the1964 Niigata earthquake

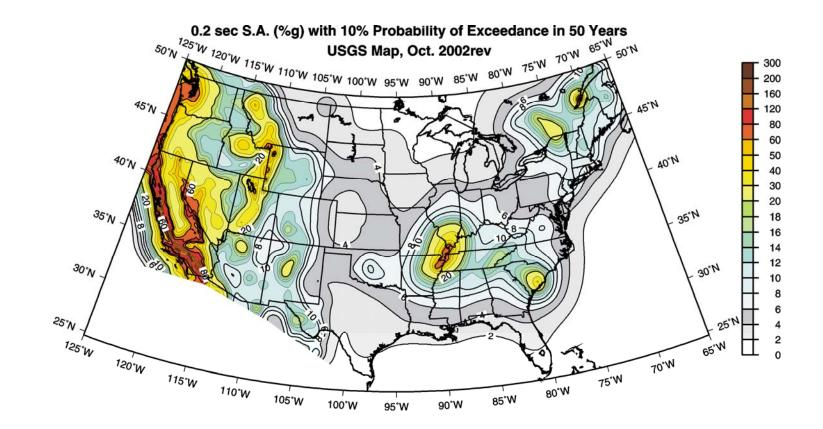


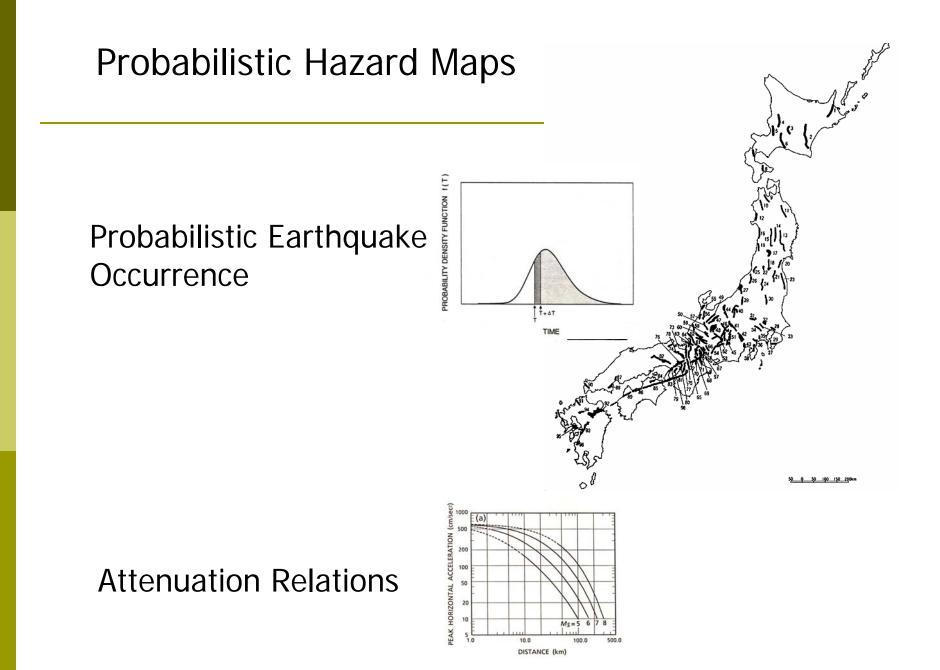




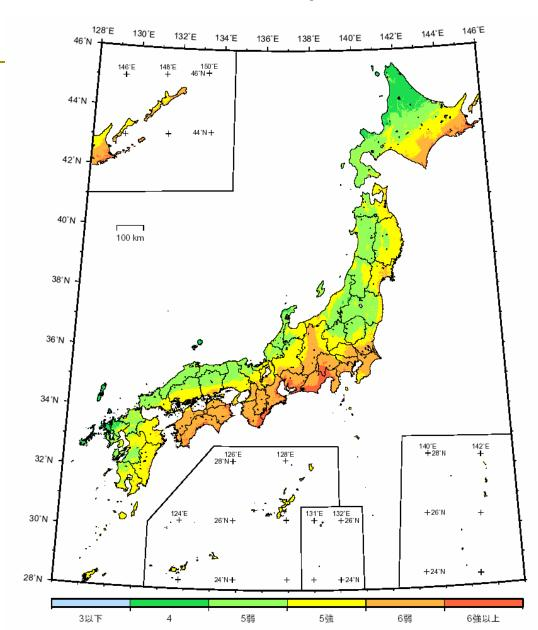
# Hazard maps

# Show the distribution of shaking that has a certain probability of occurring





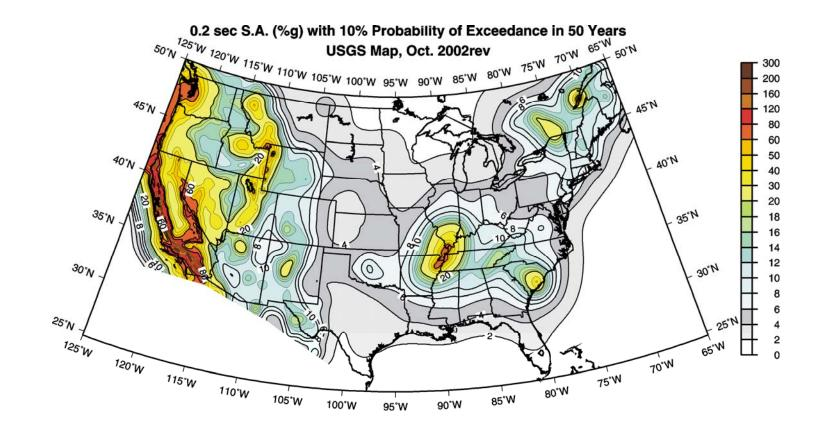
## Japan National Seismic Hazard Maps



Probabilty of exceedence 10% in 50 years

# Hazard maps

## Map peak ground acceleration (PGA) or spectral acceleration for given frequencies.



## Conclusions

- Most severe (high-frequency) shaking is close to the fault, so often smaller earthquakes near populated areas cause huge damage.
- To evaluate the shaking damage, we need information for the amplitudes and frequencies of strong ground motions as a function of distance (attenuation relations).
- Local site effects can be very important (Mexico City).
- Other damaging effects are due to Tsunamis, Fires, Landslides, Ground Deformations, Liquefaction